#### FREDERICK COUNTY

## **ROADWAY CLOSURE**

## **APPLICATION OVERVIEW**







# BACKGROUND

- During Emergency Operation Center (EOC) activation for the Blizzard of 2010, Frederick County Staff identified the need to improve the tracking of road closures.
- \* Closure information comes from multiple jurisdictions (Frederick County, Frederick City, SHA, Emergency Communications 911) in various media formats (emails, websites, Computer Aided Dispatch).
- There was no standard for reporting closure information.
- There was no local map.

# **OBJECTIVE**

- Create a centralized location to capture the geometry and descriptive data for road closures to be used by multiple internal and external agencies
- Track day to day road closures such bridge, road, or utility construction, and maintenance
- Track large-scale closures such as spring flood events, hurricanes, or the Blizzard of 2010
- Filter road closures by time, reporting agency, lane status, and road closure type
  - + DPW staff could search for roads currently closed by debris and know instantly which roads still require attention.
  - + Filtering by a specific data range provides a historical timeline useful to Emergency Management staff in preparation of After Action Reports (AARs) and loss reimbursement applications
- Share the data with county citizens and regional agencies
  - + The descriptive text can be used to generate website content
  - + The live map service can be activated into the At A Glance web mapping application.

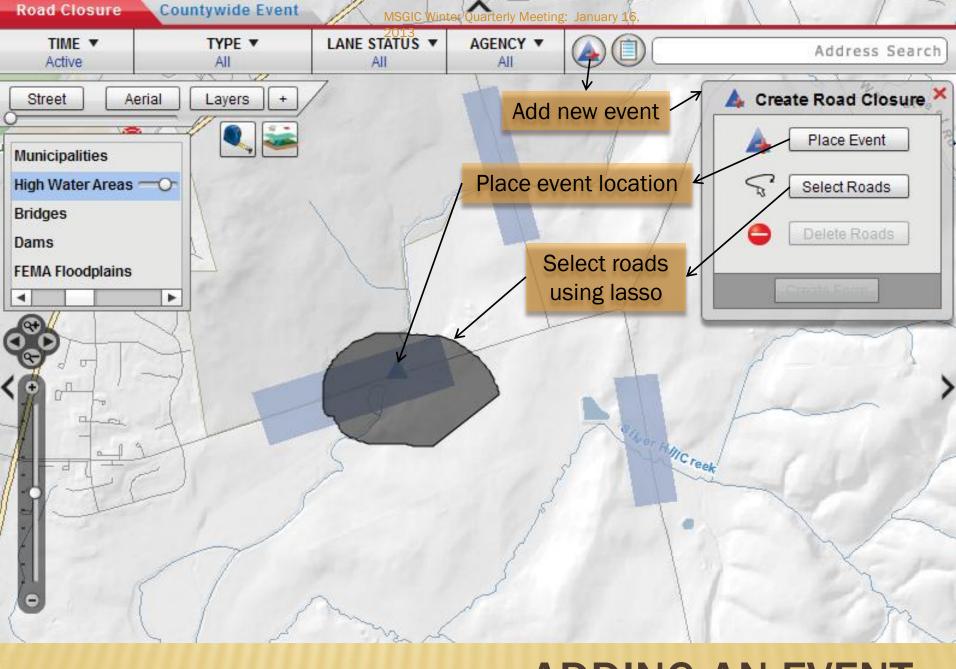
#### **DEVELOPMENT PLATFORM**

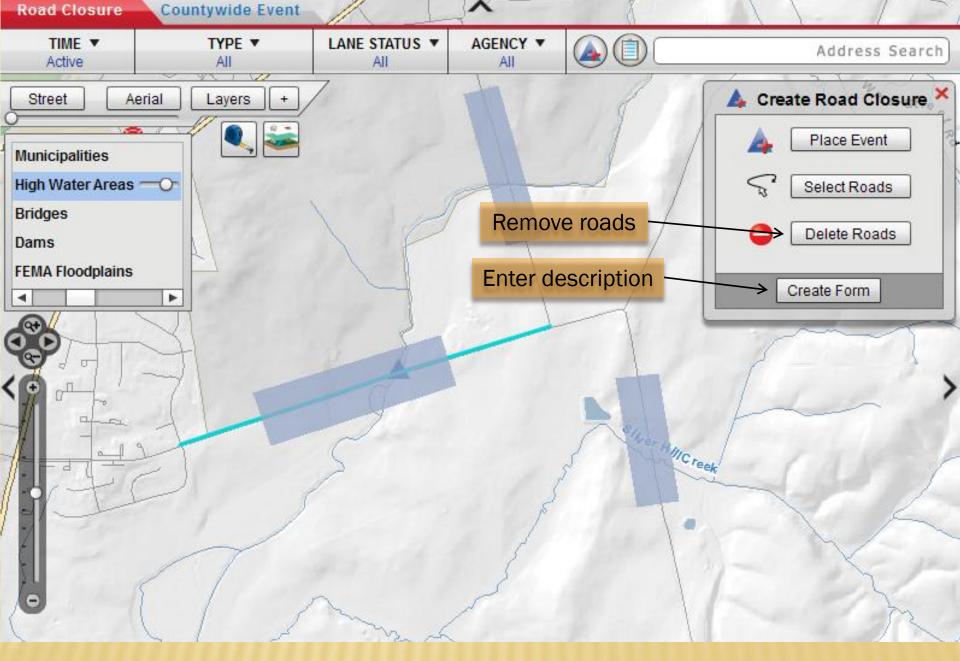
#### Standalone Custom Adobe Flash Application, uses following:

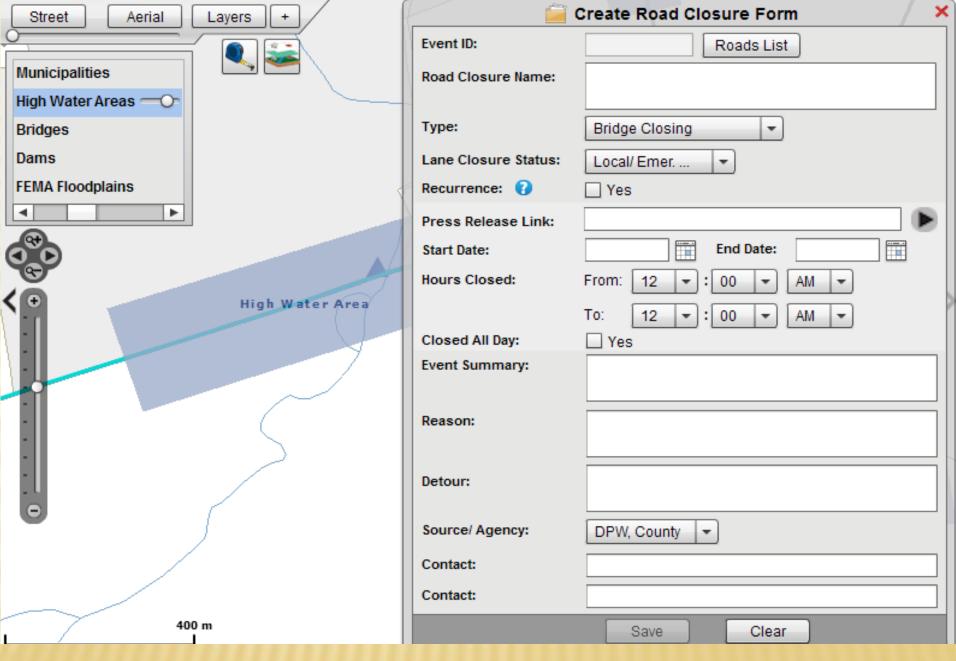
- Adobe Flash Catalyst CS5 (discontinued) Initial design/layout
- Adobe Illustrator/Photoshop CS5
- Flash Builder 4.6 Adobe Flex 4.1 SDK
- ArcGIS API for Flex 2.1
- Adobe Flex Connector for MS SQL Server ASP Facilitates communication with SQL Server, all data maintained through SQL
- AlivePDF PDF plug-in for Flex

#### **Activation Tool**

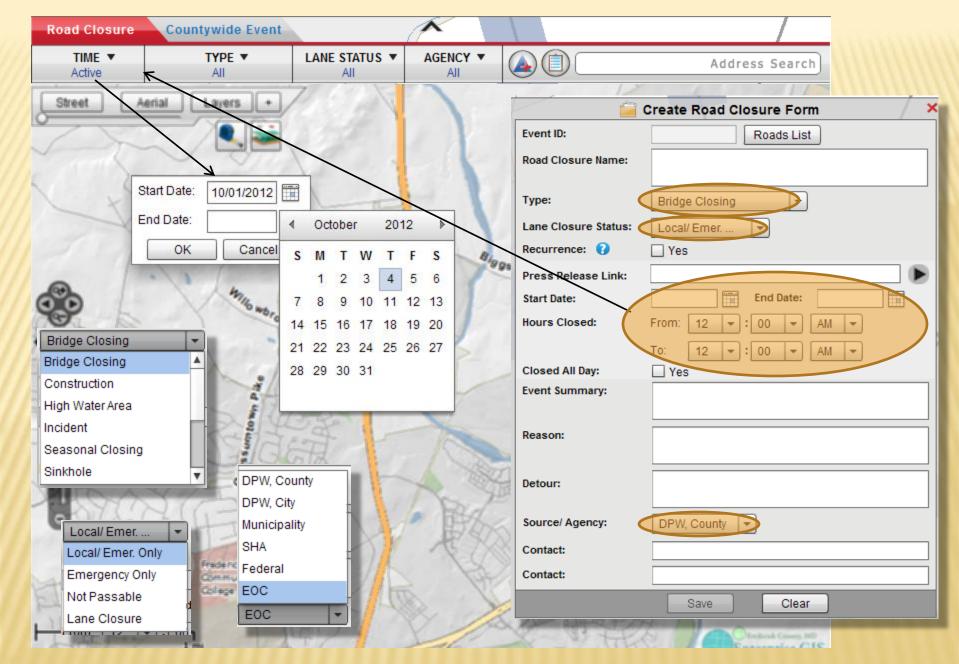
- NET Framework 4.0
- Primary configuration through XML

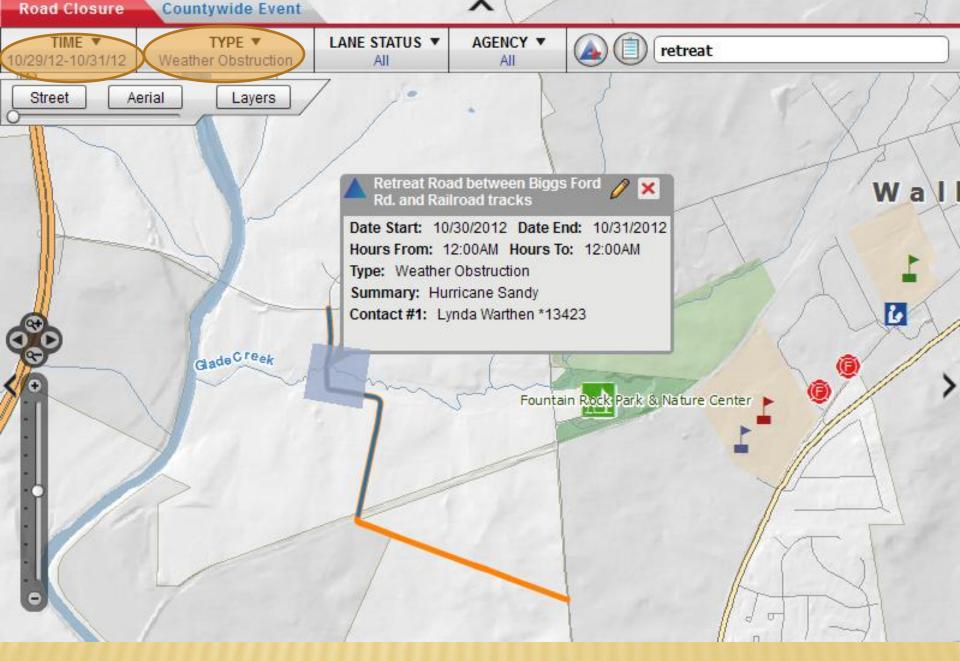


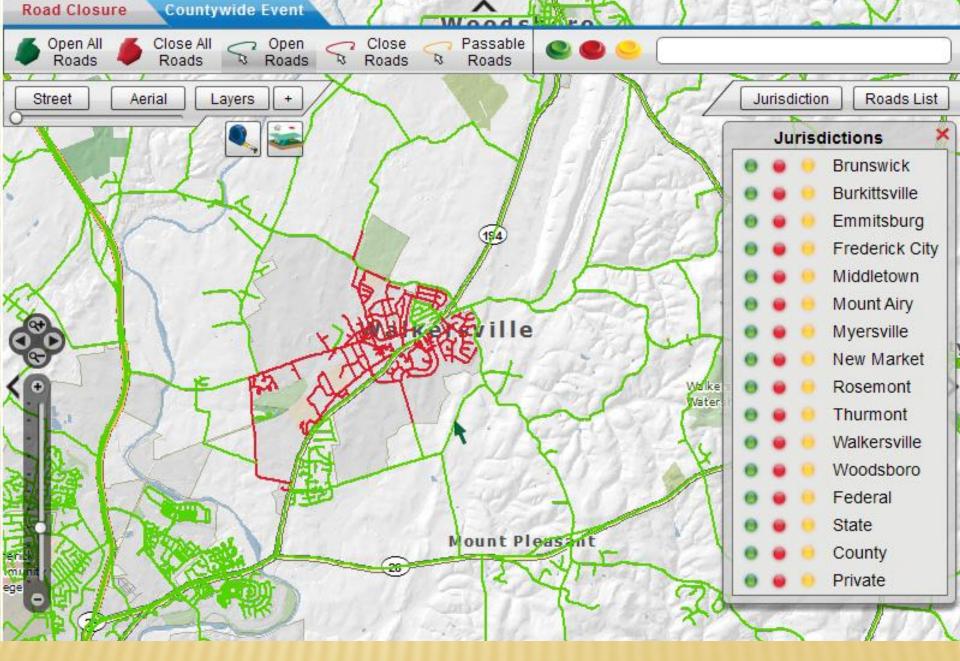




# **ADDING AN EVENT...**



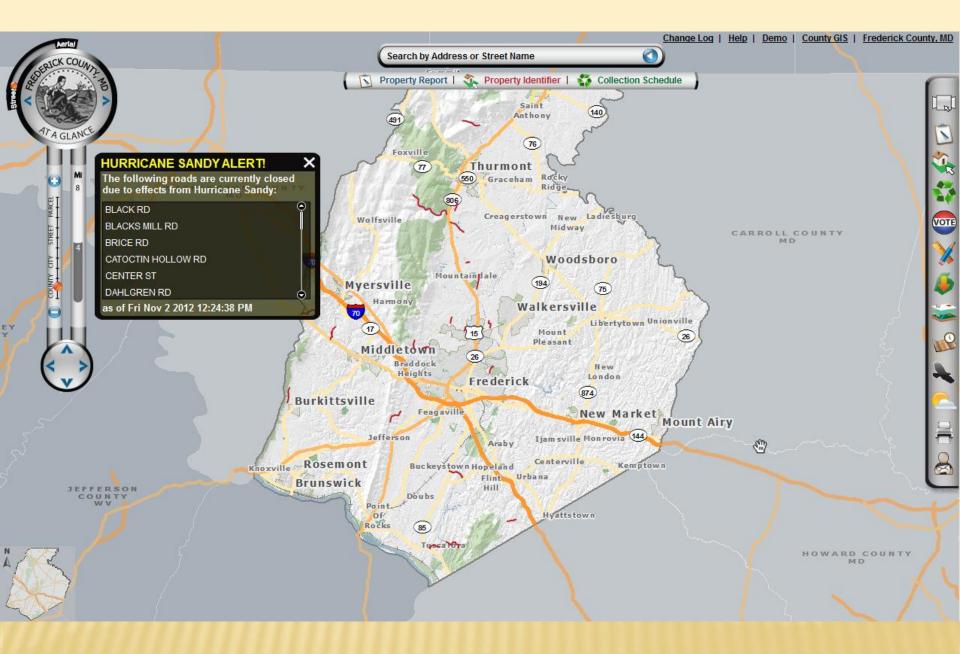


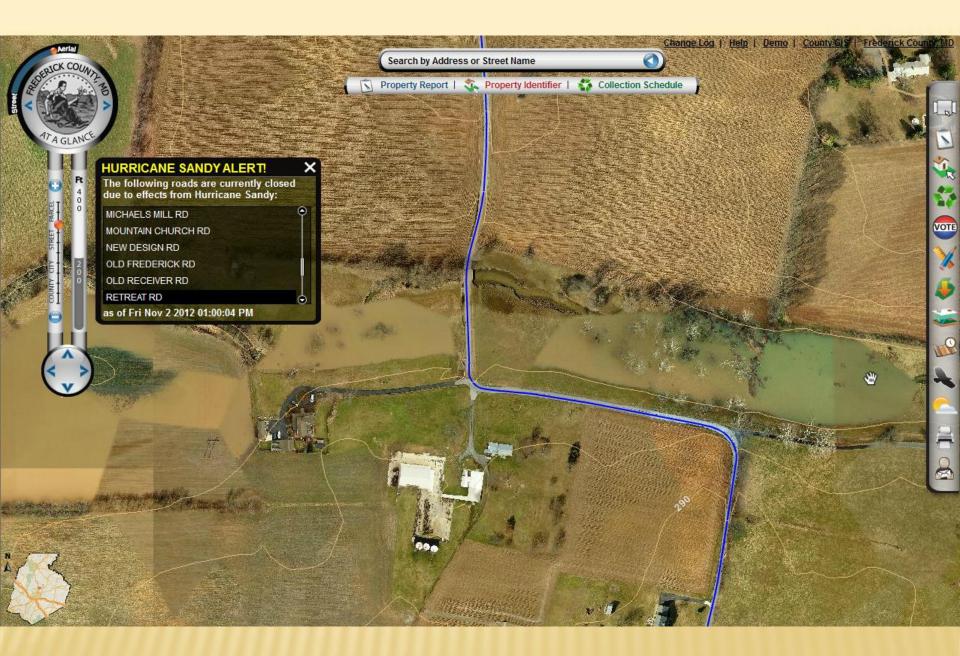


# OTHER DESIGN BENEFITS

- Ability to turn on or add new data layers
  - + SHA CHART incidents and camera feeds
  - + CAD Fire/ EMS Incidents
  - + High water, dams, floodplains, etc
  - + Toxic plume models, spills, or special event boundaries added on the fly
- Use of county street or orthophoto base map background
- Zoom to closure event from list of events
- Search by address
- The email notification option allows the user to email the newly generated event information to a specified list of addresses.
- The resulting map service can be used for map production in ArcMap and shared as a feed into other web mapping applications like Frederick County's At A Glance.







## **NOW WHAT?**

- Push closure lists to website
  - + External tool to review and export to web site, csv, or other formats
- Integrate closures from CAD (Intergraph)
- Bring in more regional jurisdictions and agencies to participate

#### **CONTACT AND DEMONSTRATION SITE**

#### Lynda Warthen

301-600-6795

LWarthen@frederickcountymd.gov

#### Chris Corbelli

301-600-6737

CCorbelli@frederickcountymd.gov

## **GIS** Enterprise

301-600-0077

IITEnterpriseGIS@frederickcountymd.gov

Roadway Closure Application Read Only Demo Site