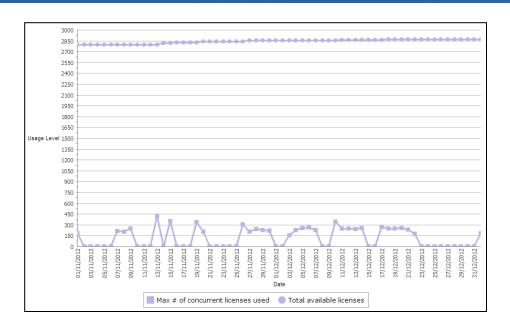
MD iMAP UPDATES

JANUARY 16, 2013



ELA LICENSE UTILIZATION

- Maximum number of concurrent license usage to date: 424 (~14%)
- Number of unique users: 352



 Current participating agencies: DBED, DHCD, DHMH, DNR, DoIT, MDA, MDE, MDP, MDTA, MLIS, MTA & SHA

SUBCOMMITTEE RESTRUCTURING

Application Subcommittee

- Kaushik Dutta <u>kdutta1@mdta.state.md.us</u>
- Jason Keppler <u>jason.keppler@maryland.gov</u>

Data & Resources Subcommittee

Lisa Lowe – <u>lisa.lowe@maryland.gov</u>

Outreach Subcommittee

- Mark Helmken <u>mhelmken@towson.edu</u>
- Scott Jeffrey <u>sjeffrey@ccbcmd.edu</u>
- Julia Fischer <u>julia.fischer@maryland.gov</u>

SUBCOMMITTEE RESTRUCTURING

- Dissolved Security Subcommittee into Application Subcommittee
- Actively recruiting members to participate in the Data & Resources Subcommittee

APPLICATION SUBCOMMITTEE

Application Template Updates

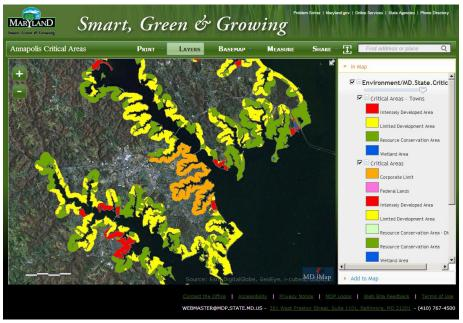
- Adjusting layout to more closely adhere to State standards
- Updating base code to take advantage of new released version of ArcGIS API for JavaScript
- Moving forward with development of Smart,
 Green and Growing applications first
- Integrating with ArcGIS Server 10.1 services

APPLICATION SUBCOMMITTEE

Standard Template

Template modified for DNR website





APPLICATION SUBCOMMITTEE

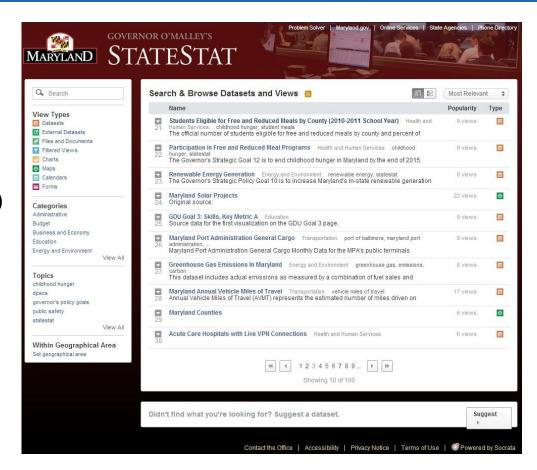
Geocortex Demo (http://www.geocortex.com)

- Product by Latitude Geographics
- Suite of tools supplemental to ArcGIS Server
- Allows for deployment of applications using available services (Silverlight, HTML5, Flex)
- Provides workflow component which facilitates inclusion or creation of geoprocessing tools to the application

Data & Resources Subcommittee

Open Data/Socrata

- CGIS developed tool to transfer shapefiles from MD iMap to Socrata
- Expect to research creation of Socrata data into services





DATA & RESOURCES SUBCOMMITTEE

Data Restructuring

- Migrating map services to ArcGIS 10.1
- Simultaneously reorganizing data and map services
 - Remove duplicate services
 - o Examine and rectify data gaps
- Projection change to: Web Mercator
- Reorganizing locations of hardware, including potential to utilize Cloud services

DATA & RESOURCES SUBCOMMITTEE

- Adjust current ISO categories to better accommodate existing and future data
 - Administrative Boundaries
 - o Agriculture
 - Biota
 - Business and Economy
 - Demographic
 - Elevation
 - o Environment
 - Geoscientific Information
 - Health
 - Historic
 - Hydrology

- Imagery Basemaps EarthCover
- Intelligence Military
- Location
- Planning Cadastre
- Public Safety
- Society
- Structure
- Transportation
- Utilities Communication
- Weather

DATA & RESOURCES SUBCOMMITTEE

Cascading Geocoder

- CGIS actively working on building geocoder with multiple components
 - MDPV Address Points
 - Statewide Centerlines
 - ZIP Codes
 - Municipalities
 - Intersections

- Highway Exits
- Mile Markers
- Community Anchor Institutions
- Points of Interest
- Place Names
- Actively collecting data to populate geocoders
- Next steps: build geocoder and conduct testing

EXECUTIVE COMMITTEE MEETINGS

- Wednesday, January 30th (9:30 a.m. 2:30p.m.)
- MDOT: Harry Hughes Conference Room
- Topics To Be Covered:
 - Executive Discussion
 - Application Template
 - ELA License Usage Statistics
 - Statewide Addressing Project

- Statewide Situational Awareness
- MD iMap System Upgrade
- MD iMap Data Migration

TECHNICAL COMMITTEE MEETINGS

- Tuesday, February 5th (1 3p.m.) @ MDE
 (1800 Washington Blvd., Baltimore, MD 21230)
- Call-in Number: 410-537-4281 or WebEx
- Participation: Open & Welcome
- Meetings: 1st Tuesdays of the Month
- Contact: Julia Fischer (julia.fischer@maryland.gov) or Frank Siano (fsiano@mde.state.md.us)