Martin O'Malley Governor Anthony Brown



GIO Report

MSGIC Spring 4/18/2012

Barney Krucoff Geographic Information Officer <u>Barney.Krucoff@maryland.gov</u>


2013?



Consolidation in place. Five GIS positions moving to

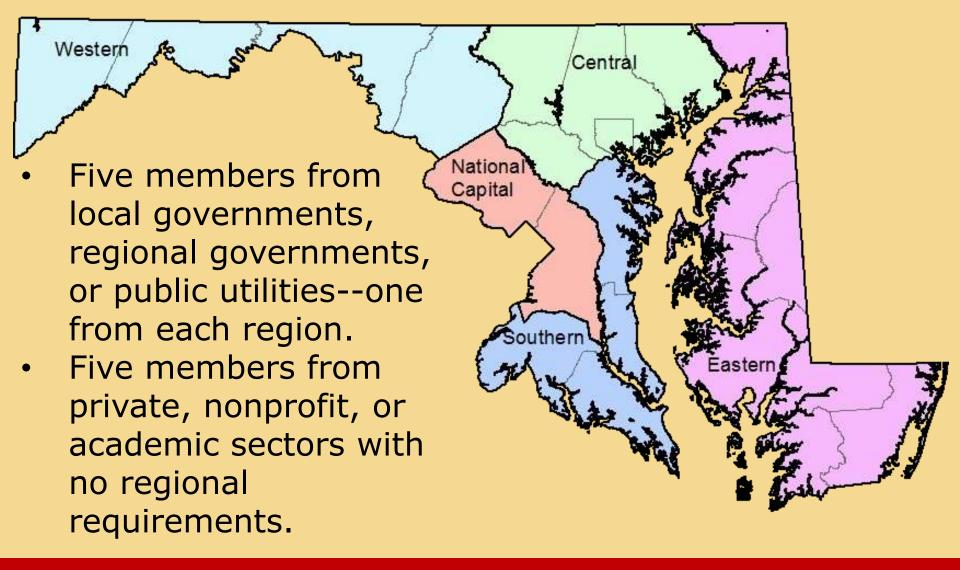
DEMATMENT OF INFORMATION DECENCLOGY

 Rest of budget somewhere between doomsday and as expected.



- MD iMap
- March 13, Executive Order 01.01.2012.04 <u>http://www.imap.maryland.gov/Portal/adm</u> <u>in.asp</u>
- Appointment Process <u>www.imap.maryland.gov/Portal/execappoint.asp</u>
- Schedule:
 - Applications due May 18 at noon
 - Appointments made early June
 - First quarterly meeting in July





Who we are looking for and how to apply

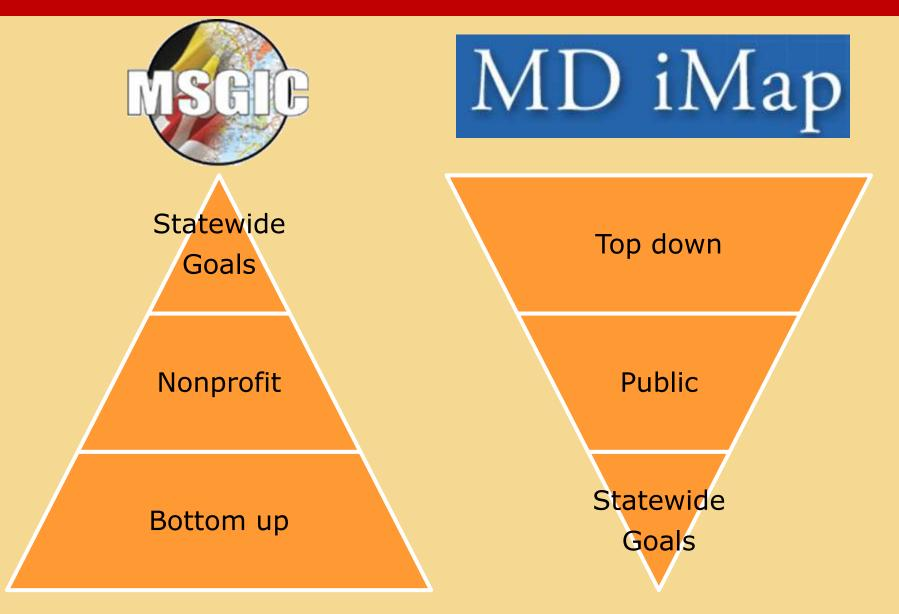


- Marylanders with knowledge and interest in geospatial data, technology, and policy. Plus the ability to represent a constituency.
- Formal application process coming soon. Package likely to include
 - government CV form (background check will be run).
 - statement of interest and qualifications (short).
 - one letter of support (no reserved seats).



Statewide GIS Coordination Team





Maryland FGDC CAP Grants





- Strengthening the Maryland Statewide Inventory
 - Towson University Center for GIS
- Property mapping business plan
 - Maryland department of planning
- Assessing the Potential Benefits of Hosting Maryland's Basemap in the Cloud
 - Towson University Center for GIS

More Cloud Pilots



- ArcGIS Online Premium
- Google Earth Builder
- Socrata

MD iMap