

A commitment to excellence in the development and coordination of geographic information technologies.

WELCOME

MSGIC 2018 Spring Quarterly Meeting





























Wi-Fi:

A commitment to excellence in the development and coordination of geographic information technologies.

Maryland State Geographic Information Committee (MSGIC) 2018 Spring Quarterly Meeting

April 18th, 2018

Hagerstown, MD

A commitment to excellence in the development and coordination of geographic information technologies.

Welcome and Opening Remarks

Patrick Callahan (MSGIC Chair)



A commitment to excellence in the development and coordination of geographic information technologies.

Breakfast Sponsor Spotlight

Andrew Jordan – Fugro USA





A commitment to excellence in the development and coordination of geographic information technologies.

MSGIC Business

Financial Report

2018 Initiatives – Membership Tracking - Update



A commitment to excellence in the development and coordination of geographic information technologies.

Financial Report

Treasurer: Al Wainger

Finance Report (April 9th, 2018):

TOTAL INCOME: \$5,093.94

TOTAL EXPENSES: \$1,728.05

NET INCOME: \$3,365.89

ACCOUNT BALANCE: \$27,690.92

By-Laws: No Changes

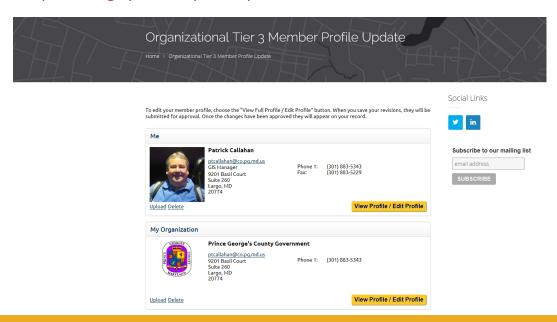


A commitment to excellence in the development and coordination of geographic information technologies.

Membership Tracking

Strategic Goals Year 1: Communication

- Establish unified communication ecosystem to streamline how the message gets delivered to the broad membership or specific sub committees/caucuses. This includes social media, email, and CRM/XRM system. Deploy CRM/XRM within 1st quarter of MSGIC EC Year 18
 - Membership Tracking System in place April 9th, 2018





A commitment to excellence in the development and coordination of geographic information technologies.

Membership Tracking

Back to Profile Overview

Membership Details				
BASIC INFORMATION				
	we have on file for you. In order for us to provide you with the best possible service it is owing information is correct and up to date. Please review it carefully and make corrections			
Patrick Callahan Employer: <u>Prince Geor</u> Contact (Member Num	ge's County Government			
Headshot:	Upload Delete			
Prefix:	Mr.			
First Name:	Patrick			
Initial:				
Last Name:	Callahan			
Suffix:				

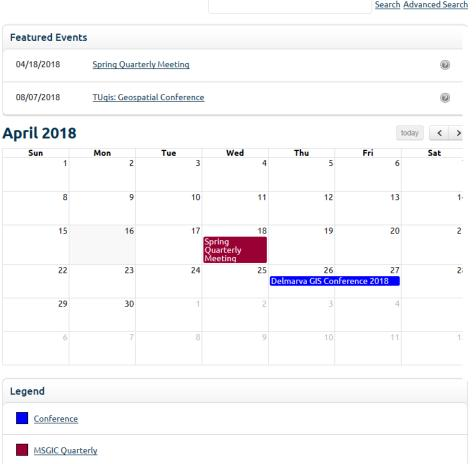
	r you to get the most out of ı. Please review the informat			
Email Address:	ptcallahan@co.pg.md.	us		
Phone 1:	(301) 883-5343		Ext	
Mobile:	() -			
ADDRESSES				
ADDRESS			TYPE	
9201 Basil Court, States	Suite 260, Largo Maryland, a	20774, United	Contact (Primary)	<u>Edit</u>
9201 Basil CT, Ro Maryland, 20774	oom 260, Largo Government , United States	Center, Largo	Mailing	Edit Delete
			Add ar	n Address
EMPLOYER				
	e edit button to edit your cor ve your employer, you can cl			
Prince George's County Government			Edit Remove Change	
PARTICIPATION HIS	STORY			
Below is the history part of.	y of any event registrations a	and any commit	ttee meetings	that you were a
FUTURE EVENTS		PU	RCHASE DATE	START DATE
Spring Quarterly Email Itinerary	Meeting	More	04/09/2018	04/18/2018
Lillait itilierary	_	PU	RCHASE DATE	START DATE
HISTORIC EVENT	S			

Cancel



A commitment to excellence in the development and coordination of geographic information technologies.

Membership Tracking



Spring Quarterly Meeting

Wednesday, April 18, 2018

Washington County Public Library		Washington St
00 Sout	h Potomac Street	"Igton St
Hagersto	wn, MD 21740	Hagerstown
Start:	Wednesday, April 18, 2018 at 10:00 AM	
End:	Wednesday, April 18, 2018 at 4:00 PM	8.
Time Zo	ne: Eastern Time	Google
		Google
🛗 Add 🗎	o my calendar 🔭 Remind Me	

Registration	
ITEM	QUANTITY
Registration	0 🔽
	Proceed

Please join us for the spring quarterly meeting at the Washington County Public Library in Hagerstown, MD. The meeting will start at 10:00 AM with a continental breakfast, and we have many exciting announcements you will not want to miss!

A commitment to excellence in the development and coordination of geographic information technologies.

Membership Tracking

Features

- Continued access to member only areas (job listings, membership directory)
 - Internship Listings are now posted on the public site
- Fully automated new member sign up
- Automatic notification of renewal for existing memberships
- PayPal connected (Credit card information can be stored for easy renewal)
- Mobile ready
- **Event signups**
- Easy to update profile
- Caucus/Subcommittee/Working Group category search and email lists
- Backend reports on members and payments




A commitment to excellence in the development and coordination of geographic information technologies.

Sign up and Renew!

Sign up for new and renewal memberships

- Current members can begin to pay renewal for membership (Current information will be preloaded from old membership site, but please review and correct any errors)
- New members can begin the sign up process
- Grace period extended to June 15th, 2018
 - Members not renewed by June 15th will be considered non-members



A commitment to excellence in the development and coordination of geographic information technologies.

Project Reports

Maryland Updates – Kevin Coyne Local Updates – Lynda Warthen Regional Updates – Charlene Howard Federal Updates

Up Next: TUgis 2018 Update

A commitment to excellence in the development and coordination of geographic information technologies.

Maryland Updates

https://maryland.maps.arcgis.com/apps/MapJournal/index.html?appid=c 95e6d540f8b43a4afd5dde65e92eabf

Presentation

TUgis 2018 Conference Update

Brad Spittel, KCI Technologies, Inc, TUgis Advisory Committee

Up Next: Working Group Updates

TUgis

Maryland's Geospatial Conference

August 7-8, 2018 | Towson, MD

Registration Opens

February 5

Map-App Competition

Due May 21

Early Bird Pricing Ends

June 22



A commitment to excellence in the development and coordination of geographic information technologies.

Working Group Reports

NG911 – Peter Hanna

Business Entity Data – Patrick McLoughlin

Career Development – Julie Spangler

Elevation - Roger Barlow/Erin Silva

Up Next: Lunch!



A commitment to excellence in the development and coordination of geographic information technologies.

PUBLIC SAFETY/NEXT GEN 911 WORKING GROUP



A commitment to excellence in the development and coordination of geographic information technologies.

BUSINESS ENTITY WORKING GROUP



A commitment to excellence in the development and coordination of geographic information technologies.

CAREERS WORKING GROUP



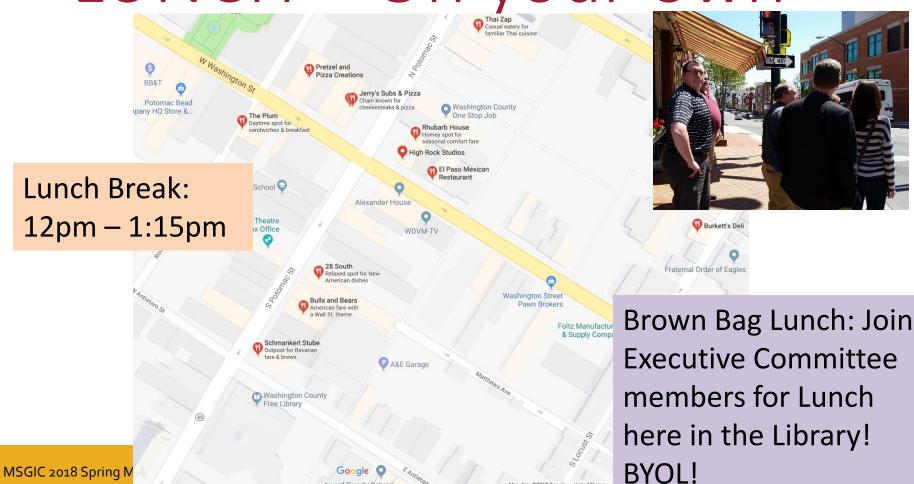
A commitment to excellence in the development and coordination of geographic information technologies.

ELEVATION WORKING GROUP



A commitment to excellence in the development and coordination of geographic information technologies.

LUNCH – On your own



A commitment to excellence in the development and coordination of geographic information technologies.

Presentation

Stormwater Data for Asset Management and Decision Making

Peter Mattejet, MDTA & Marian Batton, JMT

Up Next: Presentation

A commitment to excellence in the development and coordination of geographic information technologies.

Presentation

Defining Mapping: A Legislative Challenge

James Shaw, GPI, and Timothy Quinn, Rodgers Consulting, Inc.

Up Next: Presentation

A commitment to excellence in the development and coordination of geographic information technologies.

Presentation

The Counties of Maryland – 1632 to Today Patrick Simon, Baltimore County

Up Next: Network Break



A commitment to excellence in the development and coordination of geographic information technologies.

Networking Break

2:45pm to 3:15pm



Up Next: Presentation

A commitment to excellence in the development and coordination of geographic information technologies.

Presentation

Using R to Analyze Bunching and Gapping in Bus Routes Brad Davis, Primera



A commitment to excellence in the development and coordination of geographic information technologies.

New Business and Adjourn

Summer Quarterly Meeting: Salisbury University,

July 20th, 2018 @ 9am

Student Poster Session

Happy Hour



