A commitment to excellence in the development and coordination of geographic information technologies.

# Maryland State Geographic Information Committee (MSGIC) 2019 Spring Meeting

April 17, 2019

Washington County Public Library Hagerstown, MD

A commitment to excellence in the development and coordination of geographic information technologies.

### Welcome and Opening Remarks

Matt Sokol (MSGIC Vice Chair)



A commitment to excellence in the development and coordination of geographic information technologies.

Thank you to geographIT, a division of EBA Engineering, Inc. for sponsoring breakfast!



A commitment to excellence in the development and coordination of geographic information technologies.

## Thank you to our sponsors!

































A commitment to excellence in the development and coordination of geographic information technologies.

Chair

Julie Spangler

JMT Technology Group

Vice Chair

Matt Sokol

MD Dept. of Information Technology (DoIT)

Past Chair

Patrick Callahan

Prince George's County

Secretary

Shawn Pickett

Century Engineering

Treasurer

Al Wainger

Michael Baker Inc.

CAUCUS CHAIRS

Education

Art Lembo

Salisbury University

Federal Government

Sal LiCausi

US Army Ft George G Meade

Local Government

Chris Kephart

Caroline County

Private Industry

Niki Miller

JMT Technology Group

Regional

Erica McMaster

Washington College

State Government

Patrick McLoughlin

MD Dept. of Information Technology (DoIT)

SUBCOMMITTEE CHAIRS

Data and Resources

Cheryl Knott

BNIA-JFI

Education

Lauren McDermott

ESRGC

Advocacy

Logan Hall

**ESRGC** 

Outreach

Patrick Callahan

Prince George's County



A commitment to excellence in the development and coordination of geographic information technologies.

### **MSGIC** Business

Matt Sokol (MSGIC Vice Chair)



A commitment to excellence in the development and coordination of geographic information technologies.

- Logistics
  - Restrooms
  - Sign in sheets
- Where do I find...
  - Notes from the Executive Committee Meetings
  - Presentations from the Quarterly Meetings
  - Working Group updates
- How do I...
  - Submit an event to the MSGIC calendar
  - Submit an open position/internship

A commitment to excellence in the development and coordination of geographic information technologies.

## Financial Report as of 4/4/19

Treasurer: Al Wainger

TOTAL INCOME: \$1,685.48

TOTAL EXPENSES: \$6,551.06

NET INCOME: -\$4,865.58

ACCOUNT BALANCE: \$31,497.65

By Laws: Plan for Review!

A commitment to excellence in the development and coordination of geographic information technologies.

### 2019 Strategic Goals

- Continue 2018 focus on **communication** 
  - Email, Twitter, msgic.org
- Add 2019 focus on engagement
  - Highlight member and sponsor benefits
  - Build depth for caucus', subcommittees and working groups
- We've had to pause and take care of some housekeeping
  - Insurance
  - Membership in the Maryland NonProfits Group

A commitment to excellence in the development and coordination of geographic information technologies.

## 2019 Membership Tracking

- Maintain Membee membership tracking database
  - Blogs and "How To" guidance coming soon!
- Develop, document, and communicate policies
- **Timeline** 
  - Invoices will be sent in May 2019, due before June 30
- Submit Events to the MSGIC calendar
  - User group meetings, MapTimeBMore, etc
- RSVP's make a huge difference!!!!

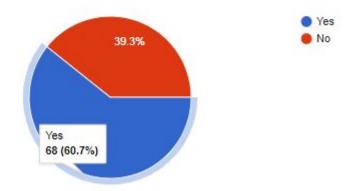


A commitment to excellence in the development and coordination of geographic information technologies.

## **Training Survey Results**

Would you pay for training for a small fee (\$200/day)?

112 responses

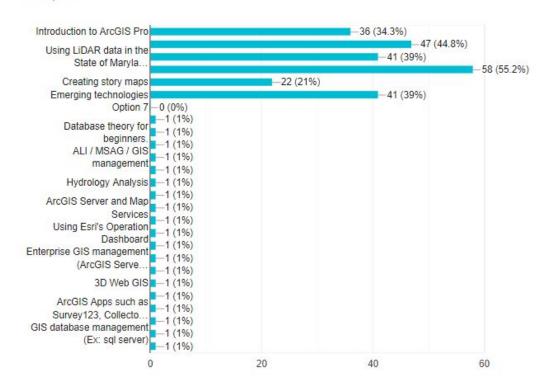




A commitment to excellence in the development and coordination of geographic information technologies.

MSGIC is considering offering technical GIS training courses in 2019 for a small fee (under \$200/day). Which of the following would you be interested in taking?

105 responses



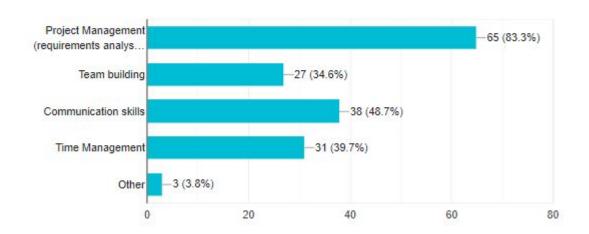


A commitment to excellence in the development and coordination of geographic information technologies.

MSGIC is also considering offering non-technical courses for GIS professionals to help them in their jobs. Which of the following would you be interested in taking?



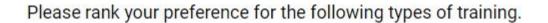
78 responses







## Maryland State Geographic Information Committee A commitment to excellence in the development and coordination of geographic information technologies.











A commitment to excellence in the development and coordination of geographic information technologies.

### **Sponsor Presentation**

Joe De Luca, geographIT, a division of EBA Engineering, Inc.



A commitment to excellence in the development and coordination of geographic information technologies.

### **Project Updates**

- State Updates
- **Local Updates**
- **Regional Updates**
- Federal Updates



A commitment to excellence in the development and coordination of geographic information technologies.

### **Networking Break!**

Be back in your seats for 11:45 am!

A commitment to excellence in the development and coordination of geographic information technologies.

### Presentation

Surveying: Then and Now

Bill Bower, CBJ Assoc. and David Comer, Ben Dyer Assoc.



A commitment to excellence in the development and coordination of geographic information technologies.

### Lunch - On Your Own

Be back and ready to go by 1:30 pm!



A commitment to excellence in the development and coordination of geographic information technologies.

### TUgis 2019 Update

A commitment to excellence in the development and coordination of geographic information technologies.

### Presentation

Esri Developer Resources

Anthony Puzzo, Esri

A commitment to excellence in the development and coordination of geographic information technologies.

## Working Group Lightning Updates

- Public Safety, Cheryl Knott
- Business Entity Data, Doug Adams
- Career Development, Mike Herzberger
- Elevation, Erin Silva & Roger Barlow
- UAS, Al Wainger



A commitment to excellence in the development and coordination of geographic information technologies.

### **Networking Break!**

Be back in your seats for 3 pm!

A commitment to excellence in the development and coordination of geographic information technologies.

### Presentation

The ROI of 360 Degree Imagery: A Case Study

Jason Sealy and Jim Michel, Cyclomedia



A commitment to excellence in the development and coordination of geographic information technologies.

### New Business & Adjourn