Vision Zero Prince George's ESRI ArcGIS Hub Site MSGIC Quarterly Meeting April 20, 2022













GOAL Eliminate traffic related serious injuries and deaths on Prince George's County roadways by 2040.

VISIONZERO prince george's

Vision Zero is a strategy to eliminate all traffic fatalities and severe injuries, while increasing safe, healthy, equitable mobility for all.

We are bringing key stakeholders together to declare that tragic roadway crashes are preventable with the right actions and commitment.

The Department of Public Works and Transportation is the lead agency.

ArcGIS Hub provides an enhanced platform for DPW&T to collaborate with the public and partner agencies.

VISION ZERO PARTNERS







































Transparent Progress with accomplishments and ongoing initiatives

Website Objectives
with ArcGIS Hub

Accessible Data through GIS



Strengthen Engagement, especially with youth

About Vision Zero

Our Strategy

Recent Progress

Safety Improvements

Crash Data

Resources

Get Involved

Kids Corner

Youth Ambassadors



Vision Zero Outreach and Education Storymap

- Interactive Storymap Tour
- Explore how we've promoted Vision Zero throughout Prince George's County
- Catalogue our impact as part of the Vision Zero **Education** Strategy



Woodlawn Community Meeting

The Department of Public Works and Transportation visited the Woodlawn Community to introduce the...



Washington Region Vision Zero Summit

The Washington Area Bicyclist Association sponsored a virtual Washington Region Vision...



STEAM Fest

The M-NCPPC's Department of Parks and Recreation hosts the annual STEAM Festival (STEAM Fest) to...



MD 214 Pedestrian Safety Audit

The State Highway Administration invited staff from the Department of Public Works and Transportatio...



Bike Helmet Giveaway & Safety Grab N' ...

The Department of Public Works and Transportation, in partnership with the M-NCPPC...

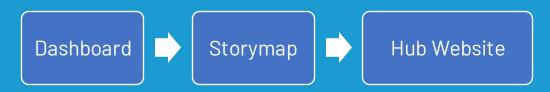


Accessible Data

Vision Zero is a data-driven strategy.

Maps and data tools are embedded directly into the Vision Zero Hub.

Crash Data Storymap



All Fatal Crashes

Pedestrian Crashes

Light Condition

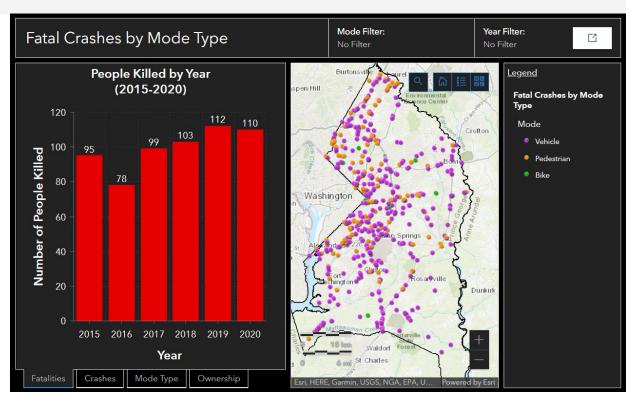
Storymap Navigation Tips

About Vision Zero

Fatal Crashes by Mode Type

Data from 2015 - 2020

The dashboard shows fatal crashes in the County while driving (purple dots), walking (orange dots), and biking (green dots). Try clicking on the points in the map to view additional crash data. To interact with the graph, and isolate the crash map by year, please click on the bar. To get back to the original settings, please, click on the bar one more time.



Accessible Data

High Injury Network



Bike and Pedestrian Crash Data

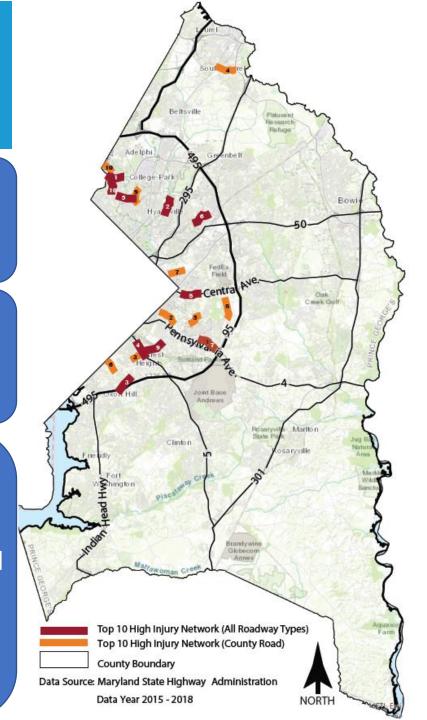


Crash Severity Index Weighting Methodology



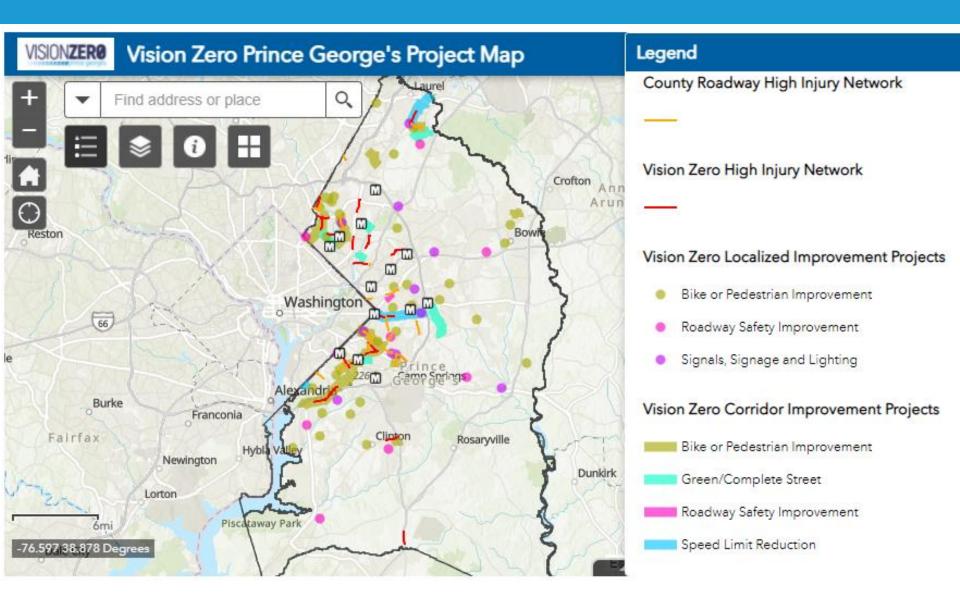
High Injury Network as a planning tool

- Identify corridors with greatest safety need
- Prioritize investments in engineering, education and enforcement
- Supports a data-driven approach



Accessible Data

The <u>Vision Zero Project Map</u> shows how localized and corridor improvement projects intersect with the High Injury Network.



Enhanced engagement with youth 12 and younger

New "Kids Corner" page will help Vision Zero reach younger audiences.

KIDS CORNER

Vision Zero is a plan to make sure no one gets hurt or killed on the road—and all ages can help! Here are safety tips, activities, and a pledge just for you.

Use what you learn to keep yourself and others safe.



Vision Zero Safety Pledge for Teens and Kids



- Look left, right and left again
- Use crosswalks when possible
- Be alert and focus on the road
- Always wear a seatbelt
- Always wear a helmet when biking
- Wear bright or reflective clothing

Share the Vision Zero Prince George's Pledge with friends and family.



VisionZeroPrinceGeorges@co.pg.md.us Tel: 301-883-5600

Vision Zero Resources for Kids





Vision Zero Activity Booklet



Vision Zero Flyer for Kids

Read in: English, Spanish,

Enhanced engagement with teens 13 and older

New "Youth Ambassadors" page will help Vision Zero reach teen and young adult audiences.



VISION ZERO YOUTH PLATFORM



Vision Zero "Focus on the Road" Traffic Safety Video Contest March 24 - April 24, 2022

Middle and High School Students!

Do you have what it takes to be a Traffic Safety Champion?

Create a 30-second video to encourage people to focus on their surroundings and put away distractions when driving, cycling and walking. We will select three middle school winners and three high school winners.

All participants will earn five (5) Student Service-Learning hours. See instructions under "How to Enter."

Enter for a chance to WIN!

Middle School Category	High School Category
1st Place: \$300 Amazon Gift Card	1st Place: \$500 Amazon Gift Card
2nd Place: \$200 Amazon Gift Card	2nd Place: \$300 Amazon Gift Card
3rd Place: \$100 Amazon Gift Card	3rd Place: \$150 Amazon Gift Card

Library of Resources

All materials, videos, and documents are centralized in one place with translations available.











Vision Zero Social Media Toolkit -April 2022

The April 2022 Social Media Toolkit includes traffic safety content for National Distracted Driving Awareness Month, Work Zone Safety Awareness Month, and Spring Break. Help spread the word by sharing this content on your social media accounts.







Safe Systems Brochure


developed by the Federal Highway

of the Vision Zero Prince George's

Administration, forms the foundation

The Safe Systems Approach,

Overview



Vision Zero Action Plan

The Vision Zero Action Plan is a roadmap to achieve zero fatalities and serious injuries on our roadways. The plan explains 40 specific actions that County stakeholders can implement to achieve Vision Zero.

View in: English Spanish French



View in: English

strategy.



Enhanced Engagement

3/20

3/21 3/22 3/23

The ArcGIS Hub platform provides easy to read website metrics.

Previous Vision Zero website monthly engagement:

300 - 500 views

New Vision Zero Hub monthly engagement:

3,000+ views



VISIONZERO

Website Objectives with ArcGIS Hub



Transparent Progress with accomplishments and ongoing initiatives

Action Plan Progress

Recent News and Events

Accessible Data through GIS

Web Maps, StoryMaps, and Dashboards embedded directly into Hub.

Strengthen Engagement, especially with youth

Resource Library

Kids Corner

Youth Ambassadors

THANK YOU! PLEASE CONTACT US

Andrea Lasker, Vision Zero Coordinator

alasker@co.pg.md.us/240-676-5640

Sydney Walker, Communications Assistant

swalker@co.pg.md.us

Zack Bishop, **Planner**

zwbishop@co.pg.md.us



VisionZeroPrinceGeorges.com





